
GILLS CREEK WATERSHED ASSOCIATION Uniting for Clean Wat

Uniting for Clean Water www.gillscreekwatershed.org

2013-2014 ANNUAL REPORT



Cover

Looking upstream from the Gills Creek bridge crossing on Devine Street just before it becomes Garners Ferry Road, this section of the creek is the focal point of the Middle Watershed Plan for turning this creek around with stream restoration, greenways, picnic spots and paddling opportunities.

This two-page spread

is a paddlers view of the creek on the stretch from Rosewood Drive to Shop Road which is also part of the Middle Watershed project for greenways and blueways.

ent's Message	. 4
s	. 5
nsors and Organizational Members .	. 7
	. 8



GILLS CREEK WATERSHED ASSOCIA

The Gills Creek Watershed

The area of the Gills Creek Watershed is 76 square miles. It contains approximately 70 miles of streams, over 47,000 acres of land, and over 100 impoundments totaling 944 acres. The primary named tributaries of the watershed are from east to west are Gills Creek, Jackson Creek and Little Jackson Creek. All three tributaries are impounded multiple times to create to create over a dozen lakes from Centennial Lake to Lake Katharine.

Downstream of Lake Katharine, Gills Creek flows freely through a variety of residential, agricultural, and commercial land uses until its confluence with the Congaree River south of I-77.

Over 140,000 people reside in the Watershed which stretches across the Town of Arcadia Lakes, City of Forest Acres, the City of Columbia, Fort Jackson, and unincorporated Richland County. Each of these jurisdictions has their own land use policies, including plans for growth, zoning regulations, development standards, and sediment and erosion control regulations. A primary goal of the GCWA is to bring together



Find out where you are in the watershed by searching for your address in the interactive map on our web site at gillscreekwateshed.org/maps

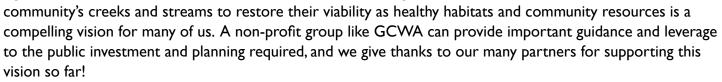
the different jurisdictions in the watershed to restore and protect the watershed through implementation of the management plan, coordinated stormwater regulations, and cooperative restoration projects.

PRESIDENT'S MESSAGE

During the past fiscal year, the Gills Creek Watershed Association continued to develop its role as a non-profit advocate for watershed issues in the community. We thank our membership, over 250 strong as of June 2014, for sustaining this effort.

The Association continues to serve as a key player in monitoring watershed issues, working with jurisdictions in our watershed, identifying opportunities and securing funding for projects to promote water quality, recreational opportunities, and optimizing the value of Gills Creek for our community.

Urban watersheds face myriad problems as a legacy of decades of careless development patterns and 'externalized costs.' It takes years of planning to build consensus and marshall the resources required to implement significant watershed restoration. But the notion of reclaiming our



Ewer Jones

Emily Freeman Jones



LLS CREEK WATERSHED ASSOCIATION

Education Committee

- Participated in community events with thousands of people in attendance and provided educational information about the watershed, major pollutants which impact water quality, and how people can become more involved.
- Spoke at 25 meetings including neighborhood and homeowner associations, civic groups, church groups, and conferences. Over 2,500 people attended these meetings.
- The Big Splash, our e-newsletter, is sent monthly to over 600 friends, with information on watershed issues and events. Past issues can be viewed at www. gillscreekwatershed.org.
- The GCWA participated in and organized a variety of clean-ups focused on trash and debris removal. Seven clean-up events were conducted throughout the watershed during FY 2013-14. Over 130 bags of trash and 11 bags of recycling were removed using entirely GCWA volunteers.

Membership Committee

- Increased our membership base to 286.
- Brought in \$5,600 in membership income
- Partnered with Rocky Branch Watershed Alliance and the Smith Branch Watershed Alliance to present the most successful Wine for Water event to date.

Financial Stewardship Committee

- Secured a five year pledge of \$15,000 from EDENS
- Exceeded the FY 2013-14 fundraising goal of \$19,500

Technical Committee

- Reviewed the technical aspects of stormwater projects of Richland County and the City of Columbia including the Owens Field Taxiway Extension, Devil's Ditch Project, the Little Jackson Creek Mitigation Project, and Owens Field Park BMP and Education Project
- · Worked with the City of Forest Acres and Richland County to review and establish a buffer ordinance for Forest Acres
- Investigated formal complaints/concerns from citizens regarding potential violations of stormwater regulations

5



Erich Miarka explaining watersheds at Brennen School.



Adopt A Highway cleanup in cooperation with Heathwood Hall



2014 ANNUAL REPORT

GCWA window display at Mast General Store

GILLS CREEK WATERSHED ASSOCIATION



Wine For Water on Earthday with Rocky Branch Watershed Alliance and Smith Branch Watershed Alliance at Senate's End



Touring the Owens Field Park improvement project



Middle Watershed project rendering of the Crowson Road area

• Provided input to Richland School District 2 for a proposed new elementary school in an environmentally sensitive area of the watershed

Special Projects: Middle Watershed Master Plan

Beginning in 2012 with a grant from the Richland County Conservation Commission, the GCWA was able to design a Master Plan of the portion of Gills Creek extending from Kilbourne Road south to Shop Road. This plan details opportunities for a greenway, stream restoration, kayak canoe launches, and stormwater best management practices (BMP) along Gills Creek. GCWA is now working to implement portions of this plan.

Owens Field Park BMP and Education Project

The GCWA, working in coordination with Richland County, was awarded a 319 nonpoint source pollution reduction grant from the South Carolina Department of Health and Environmental Control. Grant funds are being used to construct three bioretention cells at Owens Field Park that will capture and infiltrate stormwater before entering Devil's Ditch and Gills Creek.

City of Columbia Consent Decree and Supplemental Environmental Project

The GCWA helped structure the Supplemental Environmental Project (SEP) portion of the EPA/City of Columbia consent decree. A portion of SEP funds will be used for on-the-ground restoration projects and stormwater BMPs along Gills Creek.

Environmental Education Kiosks

The GCWA was awarded a grant from the Richland County Conservation Commission to install three environmental education kiosks around the Gills Creek Watershed. These kiosks will educate the public on the impairments of Gills Creek Watershed and what they can do to help.

2013-14 Board, Staff & Partners

2013-14 Board of Directors

Emily Freeman Jones, President Sam Agee, Secretary Dan Tufford, Treasurer Lewis Kirk, Technical Committee Chair Sam Agee, Membership Committee Chair Tameria Warren, Education Committee Chair Thom Bristol David Cowen Michael Criss

Advisory Board Members

James B. Atkins, Richland County Mary Caflisch, Carolina Clear, Clemson University Extension Services Quinton Epps, Richland Count Stormwater Division Victoria Kramer, City of Columbia Engineering Department Tracy Mitchell, City of Columbia Stormwater Manager

Staff

Erich Miarka, Program Coordinator

Partner Organizations

Richland County City of Columbia **City of Forest Acres** Town of Arcadia Lakes Richland County Stormwater Consortium/Carolina Clear Richland County Conservation Commission Keep the Midlands Beautiful

Sponsors


Edens Delta Interests, LLC (Tommy Thomason) The Reynolds Family Jarden Applied Materials McCormick Taylor Ben Arnold Sponsorship is available at four levels: Champion (\$5000+), Leadership (\$1000), Sponsor (\$500), and Friend (\$250).

Organizational Members

Cary Lake HOA (46 residents) Lake Katharine HOA (86 residents)

The Gills Creek Watershed Association offers homeowners associations and other organizations in the watershed the option to join for all their members. Organizational members join as a single entity using organizational funds. All members of the organization receive full benefits of membership in the GCWA.

7



Alicia de Myhrer D. Michael Kelly Carol Kososki Valerie Marcil Pete Mayers Julie Mayson Mary McIntosh Judy Timmons Mark Watson

Jim Manning, Richland County Council Carol Roberts, SCDHEC Saluda & Catawba Watershed Manager Amy Overstreet, USDA NRCS Nancy Stone-Collum, Richland County Conservation Commission Mullen Taylor, Mullen Taylor, LLC

Intertape Polymer Group City of Columbia Climate Protection Action Committee Congaree Riverkeeper **Rocky Branch Watershed Alliance River Network** American Rivers

Little Lake Katharine (18 residents) Spring Lake HOA (40 residents)

GILLS CREEK WATERSHED ASSOCIATION

Donors

Sue Barnes, Palmetto Garden Club, Mr. and Mrs. John Glenn, Frank Cox, Mark Huguley, Will Haltiwanger, William & Mary Keenan, Cornelia McGhee, David Whiteman, Jonathan and Lyssa Harvey, Frank Wiles, Whole Foods (5% day), Candytuft Garden Club, Brockman Elementary PTO, and Les Case

Neighbor Members

Sue Barnes Barbara Bowers William Dillard Barbara & Buford Goff Marjorie and Jim Hightower Jim Manning

Partner Members

Gary and Noemi Cadle Roe David Caroline Eastman Craig and Denisa Garner Bernie Gaudi Joseph Geiger Cheche and Charlie Goldman John and Rhonda Grego Bill Horton and Mary Major Linda Jackson Robert Jackson

Individual Members

- Henry Nechemias Jim Olsen Paul Palmer Lee Pippen Mark Van Popering Virginia Reynolds
- Margaret Kherlopian Cary Lafaye Robert Larsen Margaret Mayers Carol Mayfield Thomas McCartha Steve & Susan McInnis David McIntosh Carrie McIntosh Noel and Linda Morphis Leona Plaugh
- Ryan Rykaczewski Thomas Thomason Ann Yancey and Michael Tkacik Paul White Stuart White David Whiteman
- Nick Propst Mark and Deborah Robertson Chuck Salley Eric Sevigny Kathy Smith Kathy and Peter Swanson Ed and Polly Tilden Elmer Whitten Marlene Wilson and Annette Smith
- **Dianne and Terry Barnes** Marguerite Frongillo Edwin and Tracy Jones Edward Poliakoff Phil Barnes Beth Gladden Tom Kohlsaat Adelaide Powell Nena Powell Rice Mark Binkley Tom Hall Samuel J. Kopack, Jr. Carol Krebs **Robert Boney** Will Haltiwanger **Jacqueline** Prueitt Mark and Jane Salley Susan Brownlee John Hart William Latham Les Case Jonathan and Lyssa Harvey Violet Lindstrom **Barbara Slice** H. Burton Case, Jr Linda Stewart Alix Hay Richard McMackin Sandra Van Hout Gail Cole Andy Miller Braden Stoneburner Frank Cox Carolyn Hudson Amy Moore **Douglas Truslow** Cornelia McGhee Dee Dee Williams **Kirstin Dow** Belinda James Maria Platanis Dayna Ducote Mel Jenkins **Ed Wrightson**

\$50 Neighbor Membership includes discounted event tickets, t-shirt or grocery bag, a bumper sticker, and the monthly The Big Splash e-newsletter \$25 Partner Membership - includes a t-shirt or grocery bag, a bumper sticker, and the monthly The Big Splash e-newsletter \$15 Individual Membership - includes a bumper sticker, and the monthly The Big Splash e-newsletter

Hamilton, McKinney & Moss, Certified Public Accountants, conducted an audit of the Association for the fiscal year ended June 30, 2014 and presented it to the Board of Directors in October. Financial documents are available to be viewed by request.

The Gills Creek Watershed Association Byrnes Building 430C (office), 712 Main St, EWS 603 (mail), Columbia, SC 29208, 803-727-8326 www.gillscreekwatershed.org